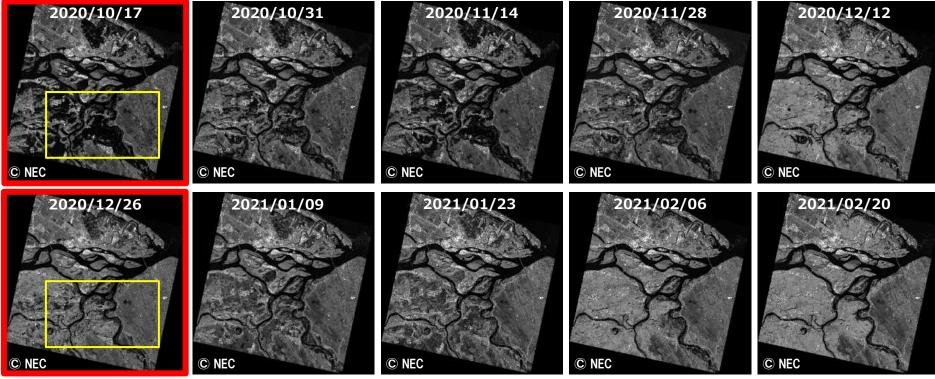

Flood in Hoi An City, Vietnam

ASNARO-2 / StripMap mode / Descending / Left / 32.3 deg / HH






Since October 2020, multiple typhoons have hit Vietnam. The results of imaging every 14 days from October 7, 2020 to the present are shown.

Flood in Hoi An City, Vietnam


Difference image between October 17, 2020 and December 26, 2020





Flood in Hoi An City, Vietnam

Enlarged views of the difference image



JEOSS Japan EC-Sata Service